SCIENTIFIC REPORTS

Received: 09 February 2016 Accepted: 27 May 2016 Published: 17 June 2016

OPEN Kolumbo submarine volcano (Greece): An active window into the **Aegean subduction system**

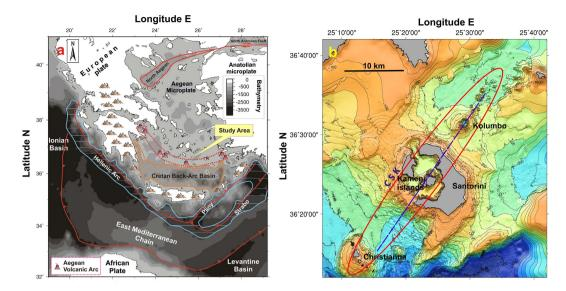
Andrea Luca Rizzo¹, Antonio Caracausi¹, Valèrie Chavagnac², Paraskevi Nomikou³, Paraskevi N. Polymenakou⁴, Manolis Mandalakis⁴, Georgios Kotoulas⁴, Antonios Magoulas⁴, Alain Castillo² & Danai Lampridou³

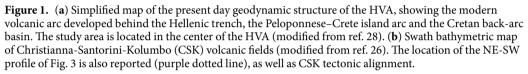
Submarine volcanism represents ~80% of the volcanic activity on Earth and is an important source of mantle-derived gases. These gases are of basic importance for the comprehension of mantle characteristics in areas where subaerial volcanism is missing or strongly modified by the presence of crustal/atmospheric components. Though, the study of submarine volcanism remains a challenge due to their hazardousness and sea-depth. Here, we report ³He/⁴He measurements in CO₂-dominated gases discharged at 500 m below sea level from the high-temperature (~220 °C) hydrothermal system of the Kolumbo submarine volcano (Greece), located 7 km northeast off Santorini Island in the central part of the Hellenic Volcanic Arc (HVA). We highlight that the mantle below Kolumbo and Santorini has a ³He/⁴He signature of at least 7.0 Ra (being Ra the ³He/⁴He ratio of atmospheric He equal to 1.39×10^{-6}), 3 Ra units higher than actually known for gases-rocks from Santorini. This ratio is also the highest measured across the HVA and is indicative of the direct degassing of a Mid-Ocean-Ridge-Basalts (MORB)-like mantle through lithospheric faults. We finally highlight that the degassing of high-temperature fluids with a MORB-like ³He/⁴He ratio corroborates a vigorous outgassing of mantlederived volatiles with potential hazard at the Kolumbo submarine volcano.

Most of the volcanic activity worldwide occurs in the oceans¹, with newly formed volcanoes at mid-ocean ridges, hot spots and volcanic island arcs. Any submarine volcanic eruption leads to a major regional disruption of the environment by modifying the chemical composition of adjacent seawaters and releasing a large amount of gases with consequences on the associated deep-sea ecosystems and atmospheric chemistry²⁻⁴. This degassing can be even more catastrophic when high volumes of volcanic gases reach the atmosphere and become lethal for humans, as occurred in 1650 A.D. at Kolumbo volcano (South Aegean Sea; Fig. 1a,b). During this submarine eruption ~70 people were killed at the nearby island of Santorini⁵. Thus, the study of submarine volcanic degassing is of great importance to better constrain the characteristics and evolution of geodynamic settings showing elevated volcanic hazard with considerable impact on the daily life of local populations.

The geochemical studies carried out on submarine fluids have been mainly focused on mid-ocean ridge hydrothermal systems⁶⁻⁸, whereas only a few of them investigated subduction zone environments^{9–12}. The HVA in the South Aegean Sea (East Mediterranean) results from the subduction of the African plate below the European one 13,14 (Fig. 1a). In the last decades, several studies were dedicated to better constrain the mantle characteristics below the HVA and understand the dynamics of this complex geodynamic setting but a general understanding has not been reached thus far¹⁵⁻²². The recent discovery of the high-temperature hydrothermal field at the Kolumbo submarine volcano²³ (Fig. 2a-c), located 7 km northeast off Santorini Island (Fig. 1b), has opened up a new opportunity to deepen our knowledge of Aegean mantle features. Indeed, Kolumbo is considered to be the most active volcanic system of the region at present time^{15,23–26}. Its magmatic activity is evidenced by numerous hydrothermal sites venting vigorously and continuously up to ~220 °C warm fluids²⁷ and CO₂-rich gases at the crater seafloor (Fig. $2a-c)^4$. This ongoing intense degassing contrasts radically with the low-temperature phenomena typically observed in the Santorini caldera, next to the Kameni islands^{4,23,28} (Fig. 1b).

¹Istituto Nazionale di Geofisica e Vulcanologia, Sezione di Palermo, Italy. ²CNRS, Géosciences Environnement Toulouse, 14 Avenue Edouard Belin, Toulouse, France. ³Department of Geology and Geoenvironment, National and Kapodistrian University of Athens, Panepistimiopolis, Zographou, Greece. ⁴Hellenic Centre for Marine Research, Institute of Marine Biology, Biotechnology and Aquaculture, Heraklion Crete, Greece. Correspondence and requests for materials should be addressed to A.L.R. (email: andrea.rizzo@ingv.it)





The Santorini-Amorgos Basin surrounding Kolumbo system, divides the HVA into a seismic-active eastern zone and a relatively quiet western $area^{29}$. The main seismic hypocentres beneath Kolumbo are located at depths of 6–9 km²⁴, indicating a high level of magmatic activity below this volcano. Accordingly, this range of depth corresponds to the location of the main magma chamber^{24,25} (Fig. 3).

The Kolumbo hydrothermal system is poorly studied^{4,30}, and little is known about the origin of fluids escaping from its seafloor (Fig. 2c) and the potential link with those emitted from Santorini subaerial vents, as well as other active volcanoes across the HVA. Here, we report on the ³He/⁴He ratios of gases discharging from seven different hydrothermal chimneys of the Kolumbo submarine volcano in order to constrain the He isotopic characteristics of the mantle beneath this key sector of the HVA. We focus on the ³He/⁴He ratio because this is the most powerful geochemical tracers to define the origin of volatiles released from the solid earth and the magmatic/mantle features^{31,32}. Indeed, ³He has a primordial origin and is preferentially degassed from the Earth's interior. Because He is highly mobile, chemically inert, physically stable and nonbiogenic, the interaction of this noble gas on its movement toward the surface is minimized, and its isotopic composition is not affected by subsequent chemical reactions⁸. It also gives unambiguous signals of magma rising up in volcanic plumbing systems³³⁻³⁶.

Geodynamic setting

The HVA is a 500 km-long curving chain of volcanoes, Pliocene to modern in age, extending from the Methana peninsular zone on the Greek mainland, through the islands of Milos-Antimilos, Santorini, Kos-Nisyros, towards the western peninsular zone in Turkey. The HVA results from the extended and elongated subduction of the African plate beneath the Eurasian continent (Fig. 1a). The plate horizontal velocities measured by GPS in the Eastern Mediterranean highlight the presence of a clockwise rotation of a broad region relative to Eurasia at rates in the range of 20–30 mm/yr^{19,22}. This rotation is combined with the continuing southward rollback of the Hellenic subduction around a pole located in Albania^{19,22}. The complex regime of movements causes a NW–SE extension in the Western Anatolia–Aegean system, which in turn leads to the thinning of the Aegean crust from roughly 50 to 25 km¹⁹. Based on seismic tomography models, the Aegean subduction is characterized by a single slab, more than 1,500 km-long, which extends down to the lower mantle²². These models also suggest that the slab does not extend far eastward and that possible ruptures are present below Nisyros volcanic system and western Turkey, where modern alkaline magmatism is present^{15,22}. In addition, P-wave velocities along the HVA indicate the presence of a low velocity zone just above the downgoing slab, which can be interpreted as the occurrence of asthenospheric mantle^{18,37}. As a result, the interface between the slab and mantle wedge is influenced by primary magmas generated in the underlying asthenosphere¹⁸.

Within the HVA, Santorini volcano is one of the most active and it is very famous worldwide because of its large explosive eruption that occurred in Bronze Age, which caused significant impacts to human populations in the eastern Mediterranean³⁸. In the Santorini area, volcanism extends northeastward into the submarine environment evidenced by a series of small craters and cones aligned along Christianna-Santorini-Kolumbo (CSK) tectonic line²⁸, which likely controls the pathways of hydrothermal circulation within the region (Fig. 1b). This is a vertical northeast trending zone, up to 30–40 km large and 45 km deep²⁹. The CSK line created an area of structural weakness, characterized by increased seismic activity²⁵, enabling the upward migration of fluids at Kolumbo. The focus of this study is dedicated to a better understanding of the composition of these fluids in order to further constrain the mantle features within the HVA.

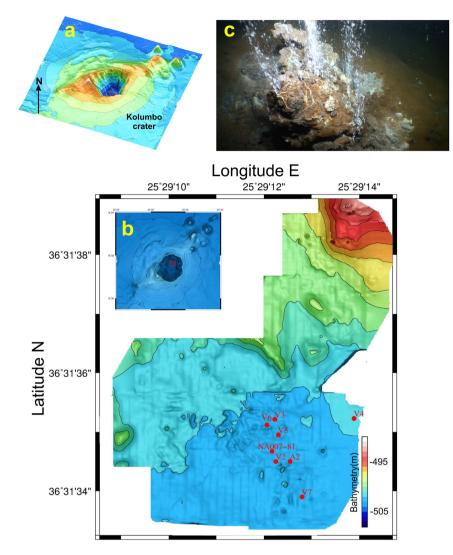


Figure 2. (a) 3D Bathymetric map of Kolumbo submarine volcano, showing the shape of the crater in whose bottom are located the hydrothermal chimneys; (b) High resolution swath bathymetric map of Kolumbo crater bottom (Fig. 1c) with the location of the sampled hydrothermal chimneys as labeled in Table 1. (c) Active hydrothermal vent discharging both gases (>99% CO₂) and high-temperature fluids collected in this work.

Results

The chemical composition of gases collected from each of the seven chimneys (Fig. 2b,c) consists of almost pure CO_2 (Table 1), in line with the findings of previous work at the same area⁴. This feature is typical of submarine volcanic emissions and it has also been observed either in hot spot systems as Loihi³⁹ (Hawaii), or in subduction-related environments like Panarea (Aeolian islands, Italy⁹), offshore NE Taiwan⁴⁰, along the Mariana and Tonga-Kermadec arcs¹¹. The O_2 (<2.1%) and N_2 (<8.5%) concentration measured in Kolumbo gases suggests a contamination by atmospheric air, which, nevertheless, has a minor influence on helium isotopic composition, as evidenced by the ⁴He/²⁰Ne ratio (9–270; Table 1) being 30 to 250 times higher than that of ambient air (⁴He/²⁰Ne = 0.318). At the bottom of Kolumbo crater, seawater exhibits acidic conditions (pH = 5), as a consequence of CO_2 release and dissolution^{3,4,30}. This dissolution, the extent of which varies depending on the actual flux of gas coming out from each vent, is responsible for the variable helium concentrations (15–41 part per million) measured in our samples (Table 1).

The 3 He/ 4 He ratios of seven gas samples are virtually identical to one another, irrespective of the vent being sampled and the extent of CO₂ dissolution, and vary in the narrow range of 7.0–7.1 Ra (Fig. 4a and Table 1). These values are slightly higher than the single previous measurement of 6.8 Ra reported for Kolumbo⁴. Because the 3 He/ 4 He ratio does not suffer any significant fractionation during gas-water interaction, it can be used to assess the origin of emitted fluids.

Discussion

Kolumbo-Santorini volcanic system. The 3 He/ 4 He ratios measured at Kolumbo (7.0–7.1 Ra) are within the typical range of values found in arc volcanoes worldwide and correspond to a MORB-like 3 He/ 4 He signature

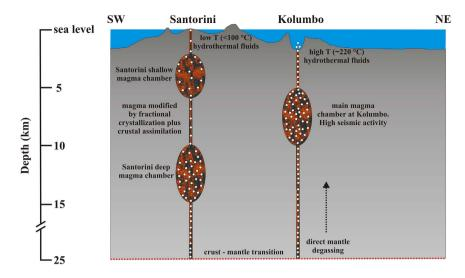


Figure 3. Cross section along ~40 km NE–SW profile (reported in Fig. 1b) moving from the Kolumbo area towards Santorini Island showing a sketch of the distinct plumbing systems beneath the two volcanoes. The depth of the magmatic chambers (dimensions not to scale) and the main volcanological, seismic and petrologic features characterizing Santorini and Kolumbo volcanic systems are also reported^{15,23–25,28,29,55,57}.

Sample	Depth (m)	Latitude	Longitude	⁴ He (ppm)	²⁰ Ne (ppm)	O ₂ (%)	N ₂ (%)	CO ₂ (%)	R/Ra	⁴ He/ ²⁰ Ne	Rc/Ra	Error (+/-)
A2	497	36°31.5700′N	25°29.2110′E	23	0.09	0.17	1.1	98.0	7.01	270.3	7.02	0.13
V2	498	36°31.5700′N	25°29.2050′E	15	1.69	2.09	8.5	88.3	6.84	9.1	7.05	0.017
V3	498	36°31.5843′N	25°29.2046′E	26	0.10	0.10	0.9	98.4	7.04	248.3	7.05	0.011
V4	498	36°31.5846′N	25°29.2378′E	22	0.84	1.08	5.0	91.5	6.95	29.1	7.05	0.012
V5	500	36°31.5790'N	25°29.2060′E	25	0.51	0.67	3.1	95.4	7.05	48.0	7.10	0.016
V6	498	36°31.5824′N	25°29.2012′E	19	0.08	0.00	0.6	97.4	7.00	234.4	7.01	0.018
V7	498	36°31.5580′N	25°29.2160′E	41	0.29	0.17	1.3	96.7	6.98	139.4	7.00	0.015
NA007-081*	502	36°31.5735′N	25°29.2034′E	24	0.03	0.01	0.3	99.4	6.84	990.0	6.84	-

Table 1. Analyses of major gaseous components, helium and neon in gases from Kolumbo hydrothermalvents. *Sample from ref. 4.

.....

of $8 \pm 1 \text{ Ra}^{8,41}$ (Fig. 4a). This finding indicates that magma degassing beneath Kolumbo and feeding its hydrothermal system has a ³He/⁴He representative of the primary source. This signature is surprisingly higher (more than 3 Ra units) than that measured in gases and rocks (fluid inclusions) of the adjacent (<7 km) Santorini island³⁴ (Fig. 4a). Indeed, gases collected between 1988 and 2001 from both Nea and Palea Kameni islets were in the range of 3.2–3.8 Ra^{17,42–44}, while during the 2011–2012 seismic, geodetic and geochemical unrest these ratios increased from 3.6 to 4.0 Ra ($\Delta Ra = 0.4$)³⁴. Also, the ³He/⁴He ratios measured in some mafic enclaves, hosted by dacitic lavas recently erupted at Nea Kameni, yielded a range of 3.1–3.6 Ra³⁴ (Fig. 4a). All these data imply that the magma residing at shallow depths into the Santorini plumbing system has a distinct and fairly consistent He-isotope signature ranging between 3 and 4 Ra.

Substantial spatial variations of the 3 He/ 4 He ratios over a 10-km distance have been recently observed at the mid oceanic ridge (7.5–10.2 Ra 45). However, to the best of our knowledge, it is rare that two distinct and active volcanic systems located only a few km apart from one another display at the same time such a wide variation in 3 He/ 4 He ratio. This finding emphasizes the importance of investigating fluids being discharged by submarine volcanic clusters with sufficient spatial coverage and resolution, if precious insights about the mantle are to be gained around the planet. In light of this, while the high 3 He/ 4 He ratios at Kolumbo can be considered representative of the mantle source beneath the submarine volcano, the lower 3 He/ 4 He values measured at Santorini lead to two fundamental questions:

- (1) Do the ³He/⁴He ratios measured at Santorini reflect a local mantle heterogeneity, despite the very short distance among the two volcanic systems?
- (2) Do these ratios reflect an addition by radiogenic ⁴He within the Santorini plumbing system of magma and/or fluids originated from a homogeneous mantle?

To decipher between the two hypotheses, we compare the lowest ⁸⁷Sr/⁸⁶Sr ratios measured in whole rocks from Santorini (0.7035^{15,46,47}) with ³He/⁴He in gases and fluid inclusions of the two volcanic systems (Fig. 4b). For completeness, in Fig. 4b we report the range of ⁸⁷Sr/⁸⁶Sr ratios measured in bulk rocks erupted in each volcanic

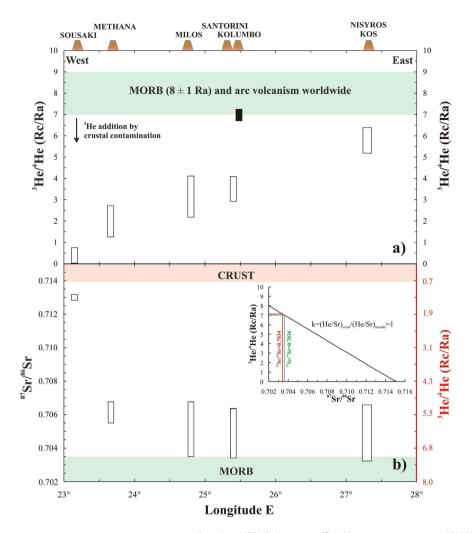


Figure 4. Along-arc variations of (**a**) ${}^{3}\text{He}{}^{4}\text{He}{}^{4,17,34,42-44}$ and (**b**) ${}^{87}\text{Sr}{}^{86}\text{Sr}$ ratios in the HVA^{15,16,46,47}. Solid black rectangle in plot 4a reproduces the range of He isotope ratios of Kolumbo gases. In the insert diagram of plot 4b we report a binary mixing between a MORB-like mantle (${}^{3}\text{He}{}^{/4}\text{He}$ = 8.0 Ra; ${}^{87}\text{Sr}{}^{/86}\text{Sr}$ = 0.7020) and a hypothetical Aegean continental crust (${}^{3}\text{He}{}^{/4}\text{He}$ = 0.03 Ra; ${}^{87}\text{Sr}{}^{/86}\text{Sr}$ = 0.7150)^{50,51}. See text for further details. Based on this mixing, the secondary y axis of plot 4b reports the expected ${}^{3}\text{He}{}^{/4}\text{He}$ ratios (red coloured) corresponding to the ${}^{87}\text{Sr}{}^{/86}\text{Sr}$ ratios reported in the left y axis.

system. In magmatic environments, these geochemical tracers are inversely correlated, in the sense that the highest He isotopic ratios correspond to the lowest Sr isotopic ratios, which are measured in the most mafic and primitive products, and vice versa. This behaviour has been observed in other magmatic systems worldwide^{48,49}, and is simplified in the insert diagram of Fig. 4b in which we plot a binary mixing line between a MORB-like mantle (${}^{3}\text{He}/{}^{4}\text{He} = 8.0 \text{ Ra}$; ${}^{87}\text{Sr}/{}^{86}\text{Sr} = 0.7020$) and a hypothetical Aegean continental crust (${}^{3}\text{He}/{}^{4}\text{He} = 0.03 \text{ Ra}$; ${}^{87}\text{Sr}/{}^{86}\text{Sr} = 0.7150$)^{50,51}. We obtain a straight line because for simplicity we assumed k = 1 (being $k = (\text{He/Sr})_{\text{crust}}/((\text{He/Sr})_{\text{mantle}})$, however slight variations of this ratio do not modify our inferences. Based on this mixing, the right y axis of plot 4b reports the expected ${}^{3}\text{He}/{}^{4}\text{He}$ ratios corresponding to the ${}^{87}\text{Sr}/{}^{86}\text{Sr}$ ratios reported in the left y axis.

Petrological studies on the HVA indicated that volcanic rocks from Santorini display compositional features typical of subduction-related tectonic settings, with a high variability of trace elements and Sr-Nd-Pb isotopes mainly ascribed to crustal assimilation processes^{15,46,47}. Considering that the most primitive products erupted at Santorini showed ⁸⁷Sr/⁸⁶Sr values as low as 0.7035^{15,46,47} (Fig. 4b), the genesis of parental magmas can be ascribed to the partial melting of a depleted, MORB-like, mantle wedge^{15,18,47,52}. As shown in the insert plot of Fig. 4b, these ⁸⁷Sr/⁸⁶Sr values are highly consistent with the ³He/⁴He ratios measured in gases at Kolumbo (7.0–7.1 Ra; see also secondary y axis in Fig. 4b). Conversely, the ³He/⁴He ratios measured in gases and rocks of Santorini (3.1–4.0 Ra) cannot account neither for the very low ⁸⁷Sr/⁸⁶Sr measured in basalts, nor for the ratios measured in mafic enclaves hosted in dacitic lavas of Nea Kameni (⁸⁷Sr/⁸⁶Sr~0.7048³⁴). This implies that the wide variability of Sr isotope composition observed among the erupted volcanic at Santorini (⁸⁷Sr/⁸⁶Sr from 0.7035 to 0.7062; Fig. 4b) is related to magmatic differentiation which predominantly takes place in a shallow magma chamber plus assimilation of crustal rocks during magma ascent plays an important role in the evolution of Santorini magmas^{15,46,47}

(Fig. 3). Accordingly, several models of assimilation plus fractional crystallization involving Santorini basalts as mafic end-members and crustal basement rocks as contaminants have been proposed^{18,46,47}.

The composition of rocks erupted from Kolumbo is much less investigated than in Santorini. Available data indicated that rocks erupted from Kolumbo volcano range from andesites to rhyolites and belong to calcalkaline series, similarly to most of the Santorini rocks¹⁵. Pumices are the main products of the last Kolumbo eruption at 1650 A.D. and lie along a magmatic evolution line similar to the suite of silicic pyroclastics from the nearby Santorinivolcano⁵³. Unfortunately, no Sr isotopic data have been published yet for Kolumbo rocks.

Recent volcanological and geochemical investigations suggested the presence of two distinct plumbing systems beneath Santorini and Kolumbo volcanic systems^{15,24} (Fig. 3). These two reservoirs are also characterized by distinct geochemical and mineralogical characteristics, suggesting that primary magmas beneath Santorini are modified by successive processes of crustal assimilation plus fractional crystallization and magma mixing^{15,18,24}. As already highlighted³⁴, the occurrence of magma contamination by crustal rocks in Santorini plumbing system would eventually lead to the reduction of ³He/⁴He ratio with regard to parental magmas. On the other hand, magmas feeding Kolumbo would derive directly from the mantle²⁴.

Santorini and Kolumbo volcanic systems lie along the same tectonic alignment that starts from Christianna north-eastwards (CSK²⁸, Fig. 1b) and share a common region of lithospheric weakness. This unequivocally indicates that these volcanic systems originated from the same geological structure, but distinct magmatic reservoirs are active in the crust beneath each one of them^{15,24} (Fig. 3). Furthermore, our data argue that the mantle below Kolumbo and Santorini can be considered homogeneous in terms of He isotope ratios (${}^{3}\text{He}/{}^{4}\text{He} \ge 7.0$ Ra). The observed He signature is MORB-like, as in most arc volcanoes worldwide in which the subduction of oceanic crust does not affect He isotopic composition of the mantle wedge^{8,41}.

If petrological features argue for primary magma undergoing differentiation plus crustal assimilation process in the magmatic plumbing systems below Santorini and Kolumbo volcanoes, then why do we observe ³He/⁴He ratios as high as 7.1 Ra only at Kolumbo? Two possible hypotheses can be proposed:

- Evolution and crustal assimilation by magma beneath Kolumbo are very low and do not imply a contribution of ⁴He-rich rocks and/or fluids;
- (2) Predominant degassing at Kolumbo occurs directly from the mantle and fluxes the plumbing system, overprinting the He isotopic signature of evolved/contaminated magmatic products.

The geological features following a cross section through Santorini and Kolumbo volcanoes indicate a similar crustal thickness (\sim 25 km⁵⁴; Fig. 3) and common basement rocks^{24,30}, discarding the first hypothesis. Furthermore, local seismological studies carried out in the area revealed an active tectonic regime beneath Kolumbo volcano characterized by the presence of faults^{24,55}, whereas there is no evidence of continuous seismic activity beneath the caldera of Santorini volcano with the exception of unrest periods^{24,25,29,56}. These geological and geophysical observations are in very good agreement with recent volcanological and marine studies that showed an intense high-temperature hydrothermal activity at Kolumbo, in comparison to the low-level activity of the Santorini caldera (submarine and subaerial fluid temperatures <100°)^{23,28,34}. As a result, we conclude that magma residing in the shallow plumbing system beneath Santorini could be volumetrically small, strongly degassed in terms of helium, and prone to the crustal-derived ⁴He contamination by surrounding rocks. On the other hand, the ³He/⁴He ratios at Kolumbo could be the result of mantle degassing (fluxing) in a regional extensive regime characterized by the presence of active lithospheric faults beneath the central part of the HVA (Fig. 1b), which would overprint the signature of ³He/⁴He of evolved/contaminated magma residing at shallow depths, thus allowing to measure mantle ratios (Figs. 3 and 4a).

Under this prism, the Kolumbo submarine volcano is conceived to represent a sort of "window" into the mantle of the central HVA.

Geodynamic implications on the Hellenic Volcanic Arc. The ³He/⁴He ratios of Kolumbo (up to 7.1 Ra) are also the highest ever measured in gases and rocks belonging to the HVA (Fig. 4a). Until now, the highest values were measured in gases emitted at Nisyros (6.2 Ra), located at the eastern side of the arc¹⁷. In this case, the presence of crustal assimilation at shallow depths below the island or the addition of radiogenic ⁴He to a MORB-like mantle wedge were considered unlikely, while the ³He/⁴He ratio of Nisyros was deemed to be representative of South Aegean mantle and consistent with the European Sub-Continental Lithospheric Mantle (SCLM; 6.1 ± 0.9 Ra). The same study identified a regional trend toward a westward decrease of ³He/⁴He ratios from Nisyros to Sousaki volcanoes (Fig. 4a) and it was attributed to a variable degree of crustal assimilation and/or to different magmatic activity in each volcanic system¹⁷.

Our current ³He/⁴He measurements from Kolumbo provide new constrains on these interpretations, because the mantle below the HVA (at least in its central sector, i.e., Kolumbo-Santorini) has an He isotopic signature compatible with a MORB-like source, and the high ³He/⁴He ratios at Kolumbo rule out the presence of a regional trend. In order to evaluate if the mantle signature beneath Kolumbo may extend up to Nisyros, we used the same approach described in the previous section based on He and Sr isotope signatures in gases and rocks. Petrological studies of the HVA indicate that the most primitive products erupted at Nisyros are characterized by ⁸⁷Sr/⁸⁶Sr values as low as 0.7034^{15,46} (Fig. 4b). These Sr isotope ratios are perfectly compatible with the high ³He/⁴He ratios measured at Kolumbo (7.0–7.1 Ra; Fig. 4b), indicating that this He isotopic signature can be considered also representative of the mantle below Nisyros. On the other hand, ³He/⁴He ratios of 6.2 Ra would be compatible with ⁸⁷Sr/⁸⁶Sr of ~0.7049 (Fig. 4b). The ⁸⁷Sr/⁸⁶Sr variability of Nisyros (0.7034–0.7064^{15,46}), which is in line with measured values at Santorini, shows that magmatic differentiation plus assimilation of crustal rocks during magma ascent could also occur in the evolution of Nisyros magmas. The occurrence of these processes in the plumbing system of the volcano is reasonably responsible of the slight lowering of ${}^{3}\text{He}/{}^{4}\text{He}$ ratios at Nisyros (6.2 Ra) compared to the pristine values obtained at Kolumbo volcano (7.0–7.1 Ra; Fig. 4a).

These new considerations can be extended westward up to Milos volcanic system, whose lowest ⁸⁷Sr/⁸⁶Sr (i.e., 0.7037^{15}) are comparable to those measured at Santorini and Nisyros (Fig. 4b). On this ground, the ³He/⁴He ratios <4 Ra^{17,44} (Fig. 4a) in our opinion indicate strong crustal contamination process that would mask the pristine isotope signature. On the other hand, the westernmost part of the HVA (from Methana to Sousaki) showed the lowest ³He/⁴He (0.17–2.6 Ra^{17,44}) and ⁸⁷Sr/⁸⁶Sr values >0.7055 even in the most mafic volcanics (basaltic-andesite to andesite of Poros and Methana^{15,46}) (Fig. 4a,b). A recent investigation based on Sr and Nd isotopes highlighted an extensive crustal assimilation at Methana, higher than in Santorini and Nisyros⁴⁶. These features strongly support the recognized variability of the He isotopic signature in these volcanic systems, even if magma mixing and mingling could simultaneously have occurred to generate the recognized variability in the petrological features of erupted volcanics⁴⁶.

Based on these arguments, we propose that the mantle below the central and eastern part of the HVA (from Milos through Santorini-Kolumbo up to Nisyros-Kos) is rather homogeneous in terms of ³He/⁴He and preserves its MORB-like magmatic signature^{8,41}.

Volcanic hazard at Kolumbo. Among the subaerial volcanoes belonging to the HVA, Nisyros and Santorini volcanoes are considered as the most active ones. In 1995–1998, the former was characterized by a seismic activity, after which the geochemical monitoring of gases collected from the fumaroles highlighted an increase of the ³He/⁴He ($\Delta Ra = 0.7$)¹⁷. This variation was related to the upward movement of subsurface magma, which triggered an enhanced contribution of mantle helium¹⁷. In 2011–2012, a seismic, geodetic and geochemical unrest took place in Santorini⁵⁶, during which an increase of ³He/⁴He ratios ($\Delta Ra = 0.4$) has been recorded in the fluids emitted at Nea and Palea Kameni³⁴. This increase was interpreted as the result of the intrusion of a more-primitive ³He-rich magma into the shallow plumbing system. These unrests observed at Nisyros and Santorini led to a general fear that an eruption could be imminent.

Based on our present results, we infer that Kolumbo submarine volcano is very active at present time and the associated volcanic hazard may be potentially high. With this in mind, the development of a regular geochemical monitoring program for this potentially dangerous submarine volcano is strongly suggested.

In summary, hydrothermal fluids from Kolumbo submarine volcano exhibited the highest 3 He/ 4 He ratios (up to 7.1 Ra) across the HVA, which are surprisingly higher (>3 Ra units) than those previously reported for the adjacent island of Santorini. These fluids reflect a direct mantle degassing that can only be produced in an extensive tectonic regime characterized by the presence of active lithospheric faults. The range of 3 He/ 4 He ratio measured at Kolumbo is the highest of all the HVA and is representative of the mantle below the central and eastern part of the HVA. The degassing of high-temperature fluids from the bottom of Kolumbo crater with a mantle-like 3 He/ 4 He ratio suggests that this submarine volcano is characterized by a vigorous activity with potential volcanic hazard.

Methods

Sampling. The Kolumbo submarine volcano is characterized by a well-defined 1500-meter-wide crater (Fig. 2a), with a rim as shallow as 17 m and a floor ~500 m below the sea level^{26,28} (Fig. 2a,b). On the active hydro-thermal vent field at the crater floor of Kolumbo (Fig. 2b), first discovered in 2006^{23} , relatively high temperatures (up to ~220 °C^{4,27}) have been measured. During the 4-SeaBiotech cruise on board of the *R/V Aegaeo* (Hellenic Centre for Marine Research) in May 2014, seafloor exploration of hydrothermal activity has been carried out with the Greek ROV Max Rover. Due to the pressure-temperature (P-T) conditions of the vents (P~50 bar, T > 200 °C), hydrothermal fluid/gas discharges are in form of clear waters together with continuous gas bubbling at different chimneys (Fig. 2c and supplementary movies).

High temperature hydrothermal gases were collected in titanium gas-tight bottles of 200 ml capacity each equipped with funnels. These bottles have been built specially to avoid out-gassing and gas leakage during recovery and were initially designed by IFREMER for the manned submersible Nautile. Additional samplers has been projected and developed by Istituto Nazionale di Geofisica e Vulcanologia (INGV), Sezione di Palermo (Italy), and experimentally used at Kolumbo. Both types of bottles have been pre-evacuated on board of the oceano-graphic vessel, just before each submersion (internal pressure $<10^{-3}$ bar). We point out that we did not observe any difference in using the two types of gas-tight samplers. For sake of clarity, sample A2 was collected with INGV-type bottle (Table 1). The gas-tight bottles were held by the ROV Max Rover of HCMR arm over the bubble streams discharged from the chimneys and then triggered to collect a sample (see supplementary movies).

We collected gas samples from seven different chimneys located at the bottom of Kolumbo crater (Fig. 2b,c). After each sampling, once the gas-tight syringes were onboard of the research vessel, gases at 50 bar were immediately extracted in stainless steel or titanium bottles for safe transportation (at lower pressures) towards the laboratory.

Analytical techniques. The analysis of chemical composition and He-Ne isotopes of the collected gases has been performed in the laboratories of INGV-Palermo. The concentrations of CO_2 , O_2 and N_2 were analyzed by a Perkin Elmer Clarus 500 gas chromatograph equipped with a 3.5-m Carboxen 1000 column and double detector (hot-wire detector and flame ionization detector), with analytical errors of <3%. ³He, ⁴He and ²⁰Ne and the ⁴He/²⁰Ne ratios were determined by separately admitting He and Ne into a split flight tube mass spectrometer (GVI-Helix SFT, for He analysis) and into a multicollector mass spectrometer (Thermo-Helix MC plus, for Ne analysis), after standard purification procedures^{32,34}. The ³He/⁴He ratio is expressed as R/Ra (being Ra the He isotope ratio of air and equal to $1.39 \cdot 10^{-6}$)⁵⁸, and the analytical error is generally below 0.3%. The ³He/⁴He values were corrected for the atmospheric contamination based on the measured ⁴He/²⁰Ne ratio³⁴ as follows:

$$R/Ra = \left((R_M/Ra)(He/Ne)_M - (He/Ne)_A \right) / \left((He/Ne)_M - (He/Ne)_A \right)$$
(1)

where subscripts M and A refer to measured and atmosphere theoretical values, respectively $[(He/Ne)_A = 0.318]^{58}$. The corrected ³He/⁴He ratios reported in the text and in Table 1 are expressed as Rc/Ra values. The correction is small or negligible for most of the samples, with the maximum bias of ~0.2 Ra appearing in the sample showing the lowest ⁴He/²⁰Ne.

References

- 1. Crisp, J. A. Rates of magma emplacement and volcanic output. J. Volcanol. Geotherm. Res. 20, 177-211 (1984).
- Chavagnac, V., German, C. R. & Taylor, R. N. Global environmental effects of large volcanic eruptions on ocean chemistry: evidence from « hydrothermal » sediments (ODP Leg 185, Site 1149). J. Geophys. Res. 113, B06201 doi: 10.1029/2007JB005333 (2008).
- 3. Brewer, P. G. A different ocean acidification hazard—The Kolumbo submarine volcano example. Geology 41, 1039-1040 (2013).
- 4. Carey, S. *et al.* CO₂ degassing from hydrothermal vents at Kolumbo submarine volcano, Greece, and the accumulation of acidic crater water. *Geology* **41**, 1035–1038 (2013).
- 5. Fouque, F. Santorini and its Eruptions (translated and annotated by A.R. McBirney, 1998): Baltimore, Maryland. John Hopkins University Press, 13–21 (1879).
- Butterfield, D. A. et al. Geochemistry of hydrothermal fluids from Axial Seamount Hydrothermal Emissions Study Vent Field, Juan de Fuca Ridge: Subseafloor boiling and subsequent fluid-rock interaction. J. Geophys. Res. 95, 12,895–12,921 (1990).
- 7. Von Damm, K. L. *et al.* Evolution of East Pacific Rise hydrothermal vent fluids following a volcanic eruption, *Nature* **375**, 47–50 (1995).
- Graham, D. W. Noble gas isotope geochemistry of Mid-Ocean ridge and Ocean island basalts: characterization of mantle source reservoirs. In *NobleGases in Geochemistry and Cosmochemistry, Rev. Mineral. Geochem.* 47, edited by Porcelli, D. P., Ballentine, C. J. & Wieler, R. Mineralogical Society of America, 247–317 (2002).
- Caracausi, A. *et al.* Changes in fluid geochemistry and physico-chemical conditions of geothermal systems caused by magmatic input: The recent abrupt outgassing off the island of Panarea (Aeolian Islands, Italy). *Geochim. Cosmochim. Acta* 69, 3045–3059 (2005).
- Lupton, J. et al. Submarine venting of liquid carbon dioxide on a Mariana Arc volcano, Geochem. Geophys. Geosyst. 7, Q08007, doi: 10.1029/2005GC001152 (2006).
- Lupton, J. et al. Venting of a separate CO₂-rich gas phase from submarine arc volcanoes: Examples from the Mariana and Tonga-Kermadec arcs. J. Geophys. Res. 113, B08S12, doi: 10.1029/2007JB005467 (2008).
- Lan, T. F. et al. Evaluating Earth degassing in subduction zones by measuring helium fluxes from the ocean floor, Earth Planet. Sci. Lett. 289, 317–322 (2010).
- 13. Le Pichon, X. & Angelier, J. The Hellenic arc and trench system: a key to the neotectonic evolution of the eastern Mediterranean area. *Tectonophysics* **60**, 1–42 (1979).
- 14. McKenzie, D. P. Active tectonics of the Mediterranean region Geophys. J. Int. 30, 109-185 (1972).
- Francalanci, L., Vougioukalakis, G. E., Perini, G. & Manetti, P. A West-East traverse along the magmatism of the South Aegean volcanic arc in the light of volcanological, chemical and isotope data. Developments in Volcanology (Amsterdam, Olanda). In *The South Aegean Active Volcanic Arc, Present Knowledge and Future Perspectives*, 7, edited by Fitykas, M. & Vougioukalakis, G. E. 65–111 (2005).
- Agostini, S., Doglioni, C., Innocenti, F., Manetti, P. & Tonarini, S. Neogene volcanism and extension in the Western Anatolian-Aegean area: A new geodynamic model. *IOP Conf. Ser.: Earth Environ. Sci.* 2, doi: 10.1088/1755-1307/2/1/012008 (2008).
- Shimizu, A., Sumino, H., Nagao, K., Notsu, K. & Mitropoulos, P. Variation in noble gas isotopic composition of gas samples from the Aegean arc, Greece. J. Volcanol. Geotherm. Res. 140, 321–339 (2005).
- Bailey, J. C., Jensen, E. S., Hansen, A., Kann, A. D. J. & Kann, K. Formation of heterogeneous magmatic series beneath North Santorini, South Aegean island arc. *Lithos* 110, 20–36 (2009).
- 19. Agostini, S., Doglioni, C., Innocenti, F., Manetti, P. & Tonarini, S. On the geodynamics of the Aegean rift, *Tectonophysics* 488, 7–21 (2010).
- Suckale, et al. High-resolution seismic imaging of the western Hellenic subduction zone using teleseismic scattered waves. Geophys. J. Int. 178, 775–791 (2009).
- Royden, L. H. & Papanikolaou, D. J. Slab segmentation and late Cenozoic disruption of the Hellenic arc, *Geochem. Geophys. Geosyst.* 12, Q03010, doi: 10.1029/2010GC003280 (2011).
- 22. Jolivet et al. Aegean tectonics: Strain localisation, slab tearing and trench retreat. Tectonophysics 597-598, 1-33 (2013).
- 23. Sigurdsson, H. et al. "Marine Investigations of Greece's Santorini Volcanic Field". EOS, 87(34), 337 (2006).
- Dimitriadis, I. et al. Seismicity and active tectonics at Coloumbo Reef (Aegean Sea, Greece): monitoring an active volcano at Santorini Volcanic Center using a temporary seismic network. Tectonophysics 465, 136–149 (2009).
- Dimitriadis, I. et al. P and S velocity structures of the Santorini–Kolumbo volcanic system (Aegean Sea, Greece) obtained by nonlinear inversion of travel times and its tectonic implications. J. Volcanol. Geotherm. Res. 195, 13–30 (2010).
- Nomikou, P. et al. Submarine volcanoes of the Kolumbo volcanic zone NE of Santorini Caldera, Greece. Global Planet. Change 90-91, 135–151. doi: 10.1016/j.gloplacha.2012.01.001 (2012).
- 27. Carey, S. et al. Exploration of the Kolumbo volcanic rift zone. Oceanography 24 (1 suppl), 24–25 doi: 10.5670/oceanog.24.1. supplement (2011).
- Nomikou, P., Papanikolaou, D., Alexandri, M., Sakellariou, D. & Rousakis, G. Submarine volcanoes along the Aegean volcanic arc. Tectonophysics 597–598, 123–146 (2013).
- Bohnhoff, M. et al. Microseismic activity in the Hellenic Volcanic Arc, Greece, with emphasis on the seismotectonic setting of the Santorini Amorgos Zone. Tectonophysics 423(1-4), 17–33 (2006).
- 30. Kilias, S. P. *et al.* New insights into hydrothermal vent processes in the unique shallow-submarine arc-volcano, Kolumbo (Santorini), Greece. *Sci. Rep.* **3**, 2421 (2013).
- Martelli, M. et al. Noble-gas signature of magmas from a heterogeneous mantle wedge: the case of Stromboli volcano (Aeolian Islands, Italy). Chem. Geol. 368, 39–53, doi: 10.1016/j.chemgeo.2014.01.003 (2014).
- 32. Di Piazza, A. *et al.* Geochemistry of the mantle source and magma feeding system beneath Turrialba volcano, Costa Rica. *Lithos* 232, 319–335 (2015).
- 33. Rizzo, A. *et al.* New insights into magma dynamics during last two eruptions of Mount Etna as inferred by geochemical monitoring from 2002 to 2005. *Geochem. Geophys. Geosyst.* **7**, Q06008, doi: 10.1029/2005GC001175 (2006).
- Rizzo, A. L. et al. New mafic magma refilling a quiescent volcano: Evidence from He-Ne-Ar isotopes during the 2011–2012 unrest at Santorini, Greece. Geochem. Geophys. Geosyst. 16, 798–814 (2015).
- Rizzo, A. L. et al. The 2014 effusive eruption at Stromboli volcano (Italy): Inferences from soil CO₂ flux and ³He/⁴He ratio in thermal waters. Geophys. Res. Lett. 42, 2235–2243 (2015b).
- 36. Sano, Y. et al. Ten-yearheliumanomalyprior to the 2014 Mt Ontakeeruption. Sci. Rep. 5, 13069, doi: 10.1038/srep13069 (2015).

- Papazachos, B. C., Dimitriadis, S. T., Panagiotopoulos, D. G., Papazachos, C. B. & Papadimitriou, E. E. Deep structure and active tectonics of the southern Aegean volcanic arc. The south Aegean active volcanic arc: present knowledge and future perspectives. *Develop. Volcanol.* 7, 47–64 (2005).
- 38. Doumas, C. G. Thera: Pompeii of the Ancient Aegean. (Thames and Hudson, 1983).
- Hilton, D. R., McMurtry, G. M. & Goff, F. Large variations in vent fluid CO₂/³He ratios signal rapid changes in magma chemistry at Loihi seamount, Hawaii. Nature. 396, 359–362 (1998).
- Yang, T. F. et al. Gas compositions and helium isotopic ratios of fluid samples around Kueishantao, NE offshore Taiwan and its tectonic implications. Geochem. J. 39, 469–480 (2005).
- Hilton, D. R., Fischer, T. P. & Marty, B. Noble gases and volatile recycling at subduction zones. In Noble Gases in Geochemistry and Cosmochemistry, Rev. Mineral. Geochem. 47, edited by Porcelli, D. P., Ballentine, C. J. & Wieler, R., Mineralogical Society of America. 319–370 (2002).
- 42. Nagao, K., Kita, I., Matsuda, J. I. & Mitropoulos, P. Noble gas isotope geochemistry of volcanic gases from the Aegean island arc, *Bull. Geol. Soc. Greece*, **25**, 33–41 (1991).
- Chiodini, G. et al. Geochemistry of Santorini fluids. In edited by R. Casale et al. The European laboratory volcanoes. Proceedings of the 2nd Workshop, Santorini, Greece, 2–4 May 1996, EUR 18161 EN, pp. 193–232, European Commission, Luxembourg (1998).
- 44. D'Alessandro, W., Brusca, L., Martelli, M., Rizzo, A. & Kyriakopoulos, K. Geochemical characterization of natural gas manifestations In Greece, edited by Koukis, G. *et al.* in Bulletin of the Geological Society of Greece: Proceedings of the 12th International Congress, Patras, Greece (2010).
- Graham, D. W., Hanan, B. B., Hémond, C., Blichert-Toft, J. & Albarede, F. Helium isotopic textures in Earth's upper mantle. Geochem. Geophys. Geosyst, doi: 101002/2014GC005264 (2014).
- 46. Elburg, M. A., Smet, I. & De Pelsmaeker, E. Influence of source materials and fractionating assemblage on magmatism along the Aegean Arc, and implications for crustal growth. From: Go 'mez-Tuena, A., Straub, S. M. & Zellmer, G. F. (eds). OrogenicAndesites and Crustal Growth. Geological Society, London, Special Publications 385 (2013).
- Zellmer, G., Turner, S. & Hawkesworth, C. Timescales of destructive plate margin magmatism: New insights from Santorini, Aegean volcanic arc, *Earth Planet. Sci. Lett.* 174, 265–281 (2000).
- Kurz, M. D., Kenna, T. C., Lassiter, J. C. & De Paolo, D. J. Helium isotopic evolution of Mauna Kea Volcano: First results from the 1 km drill core. J. Geophys. Res. 101, 11, 781–11, 791 (1996).
- 49. Martelli, M. *et al.* Helium–strontium isotope constraints on mantle evolution beneath the Roman Comagmatic Province, Italy. *Earth Planet. Sci. Lett.* **224**, 295–308 (2004).
- 50. Ozima, M. & Podosek, F. A. Noble Gas Geochemistry (Cambridge Univ. Press, NY, 1983).
- 51. Druitt, T. H. et al. Santorini volcano. Geol. Soc. Mem. 19, 165 (1999).
- 52. Vaggelli, G., Pellegrini, M., Vougioukalakis, G. E. & Francalanci, L. Highly Sr-radiogenic tholeiitic magmas in the latest interplinian activity of Santorini volcano, Greece, J. Geophys. Res. 114, B06201, doi: 10.1029/2008JB005936 (2009).
- Cantner, K., Carey, S. & Nomikou, P. Integrated volcanologic and petrologic analysis of the 1650AD eruption of Kolumbo submarine volcano, Greece. J. Volcanol. Geotherm. Res. 269, 28–43 (2014).
- 54. Makris, J. Geophysical investigations of the Hellenides. Hamburger geophysischerEinzelschriften 34, 1–124 (1977).
- Hubscher, C., Ruhnau, M. & Nomikou, P. Volcano-tectonic evolution of the polygenetic Kolumbo submarine volcano/Santorini (Aegean Sea). J. Volcanol. Geotherm. Res. 291, 101–111 (2015).
- 56. Parks, M. M. *et al.* Evolution of Santorini volcano dominated by episodic and rapid fluxes of melt from depth. *Nat. Geosci.* 5, 749–754 (2012).
- 57. Gertisser, R., Preece, K. & Keller, J. The Plinian Lower Pumice 2 eruption, Santorini, Greece: Magma evolution and volatile behaviour. J. Volcanol. Geotherm. Res. 186, 387–406 (2009).

Acknowledgements

We thank Giuseppe Riccobono and Paolo Cosenza for the technical support in the projecting and construction of the INGV-Palermo gas tight sampler used to collect part of the submarine fluids. The former also contributed to the gas collection and extraction, and in the activities on board the *R/V Aegaeo* of the Hellenic Centre for Marine Research. The officers and the crew of the R/V *Aegaeo* are especially acknowledged for their valuable help during sampling. Sampling campaign 4-Seabiotech was supported by Seabiotech project (spider.science.strath.ac.uk/ seabiotech/) funded by the European Commission within its FP7 Programme with Grant Number 311932. We are grateful to Mariano Tantillo for the isotopic analyses of noble gases and Mauro Martelli and Francesco Salerno for the analyses in gas chromatography. Comments made by three anonymous Reviewers strongly improved the manuscript.

Author Contributions

A.L.R. and P.N. conceived the study. A.L.R., V.C., P.N., P.N.P., M.M. G.K., A.M. and A.C. participated to the collection of the gas samples. A.L.R. and A.C. analyzed the gases and elaborated the data. All authors contributed to the preparation of the manuscript.

Additional Information

Supplementary information accompanies this paper at http://www.nature.com/srep

Competing financial interests: The authors declare no competing financial interests.

How to cite this article: Rizzo, A. L. *et al.* Kolumbo submarine volcano (Greece): An active window into the Aegean subduction system. *Sci. Rep.* **6**, 28013; doi: 10.1038/srep28013 (2016).

This work is licensed under a Creative Commons Attribution 4.0 International License. The images or other third party material in this article are included in the article's Creative Commons license, unless indicated otherwise in the credit line; if the material is not included under the Creative Commons license, users will need to obtain permission from the license holder to reproduce the material. To view a copy of this license, visit http://creativecommons.org/licenses/by/4.0/